

Village of Tahsis Official Community Plan Community Workshop – Presentation

DATE: October 17, 2019

TIME: 1pm-5pm

1

WHAT IS AN OFFICIAL COMMUNITY PLAN?



Official Community Plan's (OCPs) serve several critical roles for a municipality such as Tahsis:

- 1 Provides long-term vision for a community
- 2 Helps prioritize projects and services and spending of finite public money
- Provides methods for mitigating potential negative impacts with development

WHAT IS AN OFFICIAL COMMUNITY PLAN?



An OCP does not commit or authorize a municipality to proceed with any project, program or initiative specified within it;

However...

After an OCP has been adopted, all bylaws enacted or works undertaken must be consistent with the OCP.

3

WHAT IS AN OFFICIAL COMMUNITY PLAN?



Primary Purpose:

- Directional document
- Helps facilitate decisions and prioritize spending of finite financial resources.
- Provides policy guidance for initiatives developed with:
 - ✓ Other municipalities,
 - ✓ Strathcona Regional District,
 - ✓ Mowachaht/Muchalaht First Nation
 - ✓ Province,
 - ✓ Private industry, and
 - ✓ Community groups

^

HOW DRAFT OCP WAS DEVELOPED



OCP Advisory Committee:

Provided input on the project's deliverables during the OCP update as representatives of the community.

WHO:

- · Mayor Martin Davis,
- Councillors Bill Elder and Sarah Fowler, and
- Residents Tony Ellis, Aubrey Stewart and Robbi Carey.

Stakeholders:

- School District
- Strathcona Regional District
- Vancouver Island Health Authority
- Mowachaht/Muchalaht First Nation

5

HOW DRAFT OCP WAS DEVELOPED



Community Survey

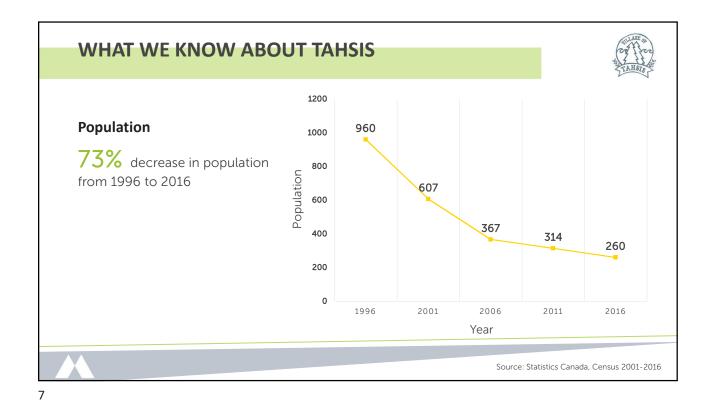
Comments and responses provided values, themes and overarching directions

Who: All Tahsis residents

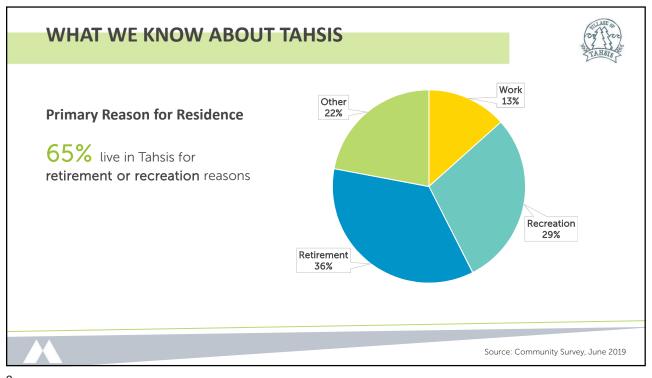
How: Mail

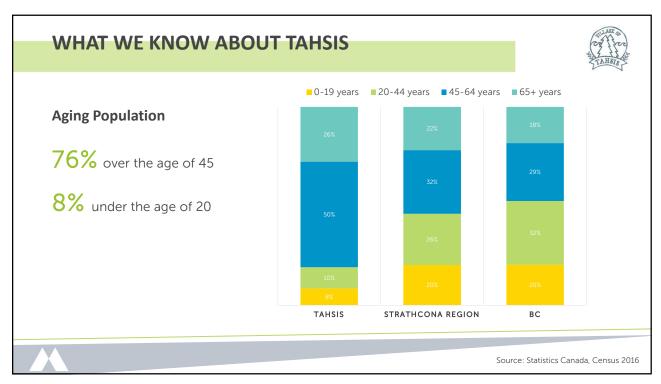
When: May-June 2019

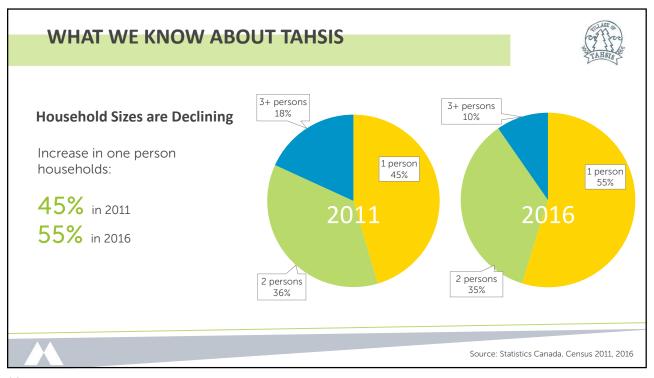


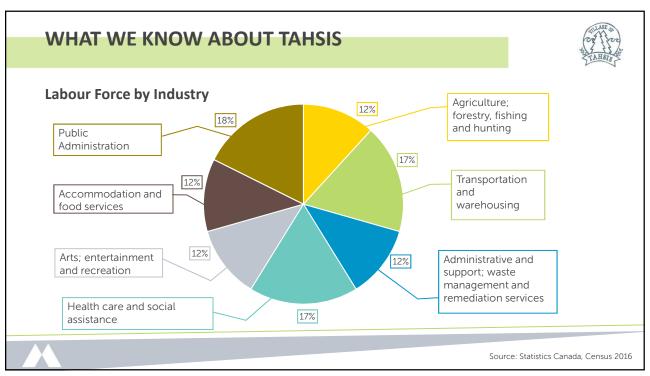


WHAT WE KNOW ABOUT TAHSIS Declining full-time population, but.... **Length of Residence** ✓ Growing part-time population • Number of dwellings around 400 6-10 years units since 2001, and ✓ Growing number of new residents 11-20 years 21-30 years **Dwellings** 2001 2006 2011 2016 **Total Dwellings** 405 406 397 400 **Total Occupied Dwellings** 270 195 170 150 Full-time Occupancy Rate 67% 48% 42% 37.5% Part-time Source: Statistics Canada, Census 2001-2016










COMMUNITY SURVEY – WHAT WE LEARNED



Summary of outcomes provided on display panels!



13

PLAN THEMES



Themes formed basis for:

- ✓ Vision Statement
- ✓ Desired Outcomes and
- ✓ Policy Directions

Themes linked together:

- ✓ Recognizing interdependencies helps make a community more resilient
- ✓ Reduces dependence on external resources
- ✓ Enables response to ongoing changes resulting from a range of externalities, including natural disasters and climate change related impacts.

PLAN THEMES



Natural Environment - environmental assets are intrinsically valuable and should be sustainably managed for the benefit of current and future generations.

Economic Vibrancy – promote what Tahsis naturally has to offer and support residents in their entrepreneurial and creative endeavors.

Infrastructure and Service – prioritize public dollars and spend where its needed most.

Community well-being – having access to healthy, fresh food and sufficient, reliable health care services is essential to quality of life.

Culture – strengthening the relationship with Mowachaht/Muchalaht First Nation has multiple benefits for both the Nation and the Village.

Sense of Community – the appearance of Tahsis is important and has a bearing on tourism.

15

OCP CONTENT



- 1.0 Introduction and Context
- 2.0 Community Vision
 - Plan Themes and Vison Statement
- 3.0 Policy Directions
 - Environment and Natural Areas
 - Housing
 - · Economy and Employment
 - Infrastructure and Transportation
 - Climate Action and Energy
 - Parks and Recreation
 - Learning, Culture, and Community Well-Being
 - Hazard and Emergency Management

Sub-Headings for Each Policy Direction

- Overview Statement
 - Provides context of policy direction
- Relationship to other Policy Directions
 - Identifies the interrelationship of each policy direction area
- Desired Outcomes
 - Goals
- Policies
 - Specific directions or actions to be taken to achieve desired outcomes


OCP CONTENT



- 4.0 Land Use
 - Land uses outline long-term desired uses on all lands within Tahsis
 - Long-term may also reflect current land uses
 - Description of land uses provided
- 5.0 Implementation
 - Tools and methods for implementing the OCP

Schedules

Maps



17

What's New: Marina Commercial Community Forest Forestry Open Space Mixed Use

DEVELOPMENT PERMIT AREAS



What are they?

Special condition areas established for managing:

- Protection natural environment (i.e., watercourses)
- Potential hazards (i.e., steep slopes, flood prone areas)
- Design of buildings (i.e., commercial, industrial)

What's required?

Development permit required for proposed development located within a development permit area

• Address special conditions



19

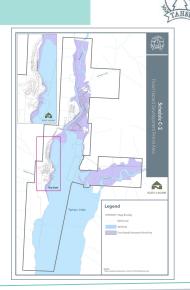
DEVELOPMENT PERMIT AREAS

Development permit areas established within Tahsis:

- Natural areas
- Steep Slopes
- Anthropogenic fill areas
- · Design of commercial and industrial development

What's new:

• Flood Hazard Development Permit Area




QUESTIONNAIRE



Questions to consider:

- Do the desired outcomes and polices reflect the values of the community?
- Is there anything that has been missed?
- What alternatives or changes would you suggest?



21

NEXT STEPS



Questionnaire comment period ends: October 31

Return to: reception@villageoftahsis.com or

Drop off at: Municipal Hall

If completed today: Leave in envelope

Tables Dark Official Community Plan
Observationsaire

Vision Statement

Those is a healing registery of professional to perform the professional transport of the professional transport o

NEXT STEPS



Following Comment period...

- ✓ Comments reviewed
- ✓ Incorporated, to extent feasible, into final OCP draft
- ✓ OCP Bylaw prepared for Council consideration
- ✓ Public Hearing

Timing: Before end of 2019.

