

# Minutes

Village of Tahsis

Meeting	Committee of the Whole	
Date	Friday, November 23, 2018	
Time	1:00 PM	
Place	Municipal Hall - Council Chambers	
Present	Mayor Martin Davis	
	Councillor Bill Elder	
	Councillor Sarah Fowler	
	Councillor Josh Lambert	
	Councillor Lynda Llewellyn	
Staff	Mark Tatchell, Chief Administrative Officer	
	Dana Goodfellow, lawyer for the Village of Tahsis (by phone)	
•	Gary Gwilt, Resource Manager, Ministry of Forests, Lands, Natural	
Guests	Resource Operations and Rural Development	
	Brenda Mann, Stewardship Officer, Ministry of Forests, Lands, Natural	
	Resource Operations and Rural Development	
	Torrance Coste, Vancouver Island Campaigner, Wilderness Committee	
	Mark Worthing, Conservation and Climate Campaigner, Sierra Club BC	
	Petra Ballyntine, Manager	
	Comox Valley & Campbell River Mental Health Substance Use Service,	
	Vancouver Island Health Authority	
Public	5 members of the public	
	Call to Order	
	Mayor Davis called the meeting to order at 1:00 PM.	
	Mayor Davis acknowledged and respected that Council is meeting upon	
	Mowachaht/ Muchalaht territory	
	Approval of the Agenda	
	Elder: COW 527/18	
	<b>THAT</b> the Agenda for the November 23, 2018 Committee of the Whole	
	meeting be adopted as presented.	CARRIED

Business Arising	1	Presentation by Ministry of Forests, Lands, Natural Resource Operations and Rural Development staff re: Ministry initiatives, McKelvie Creek watershed and Community Forest Agreement	
		Llewellyn: COW 528/18 THAT the Ministry presentation be received.	CARRIED
		Gary Gwilt and Brenda Mann provided responses to the issues and requests included in the Council's October 10, 2018 letter to Minister Doug Donaldson concerning old growth management areas, wildlife habitat features, fisheries sensitive watersheds and visual quality objectives. A summary of the presentation points is attached as Attachment "A" to these minutes. There was discussion by Council on all of the items in addition to Council expressing a desire to move ahead on a community forest. Council also expressed concerns about forest practices and the impact on the Tahsis economy and environment. Ministry staff agreed to follow up on questions posed by Council. Ministry staff proposed establishing a working group to focus on these issues.	
New Business	1	Presentation by the Wilderness Committee (Torrance Coste) and Sierra Club of BC (Mark Worthing)	
		Fowler: COW 529/18 THAT these presentations be received.	CARRIED
		The powerpoint presentations from the Torrance Coste (Wilderness Committee) and Mark Worthing (Sierra Club BC) are attached as Attachment "B". Council thanked Torrance Coste and Mark Worthing for their presentations.	
	2	Presentation on Mental Health and Substance Use Services on the North Island (Petra Ballantyne, Manager, Comox Valley & Campbell River Mental Health Substance Use Service, VIHA) - by phone LLewellyn: COW 530/18 THAT this presentations be received.	CARRIED

Petra Ballantyne described that mental health and substance use services are delivered by a clinician who visits Tahsis on a regular basis and through tele-health (video link). It takes one to three weeks on average to access services. There are no emergency mental health services in Tahsis although BC Ambulance and RCMP do respond to crises. It was noted that there are few, if any, publications or other forms of public information on mental health services in Tahsis. Ms. Ballantyne agreed to send material here for distribution.

Adjournment Llewellyn: COW 531/18 THAT the meeting adjourn at 4:55 PM

CARRIED

Certified correct this 28 Day of November 2018

**Corporate Officer** 

FLNRORD November 23, 2018 meeting with the Village of Tahsis

Attachment "A"

# **Old Growth Management**

- Licensee proposes draft OGMAs, in combination with other areas where forestry development is prevented or constrained, to meet biodiversity targets. Based on Land Use Planning guidelines (see Sue McDonald 2010 report).
- FLNRORD Regional Executive Director has authority to legalize.
- Must balance socio economic benefits with timber impact.
- OGMAS's will remain draft until completion of the Marbled Murrelet Implementation Plan.
- The Province is working collaboratively with First Nations and stakeholders on additional Marbled Murrelet Wildlife Habitat Areas (WHAs) and OGMAs consistent with the Implementation Plan direction.

# Wildlife Habitat Features

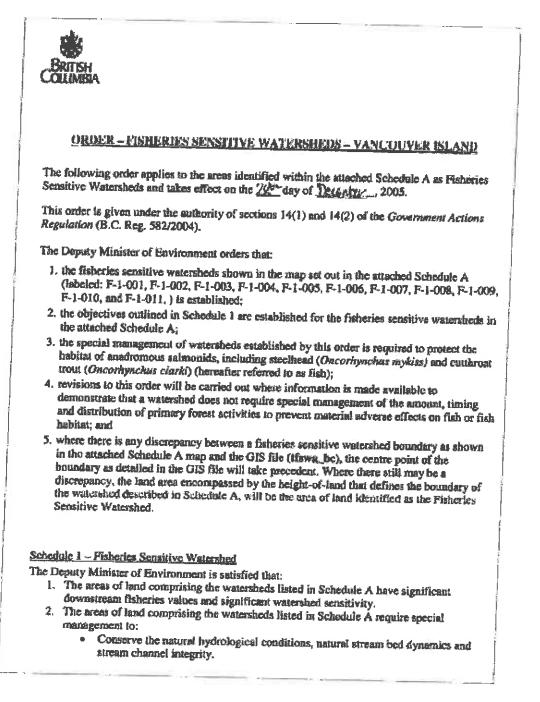
- The Kootenay Region recently established the first and only WHF order in BC. Discussions and informal consultation on WHFs around the province occurred 10 years ago with MOE as the lead including some engagement with licensees on the coast.
- Must define what a WHF is in the first place.
- Management of a WHF is similar to resource features under the FPPR 'primary forest activities...must not damage and or render ineffective the WHF'.
- Some of these features (e.g. eagle or heron nest) are protected under the Wildlife Act.
- The authority to establish WHFs rests with MOE.
- What potential WHFs are in the area? In addition checking the Conservation Data Centre, licensees would likely have records of some that we don't (eagle nest, bear den, etc...) as some are managing around these features without the legal requirement.

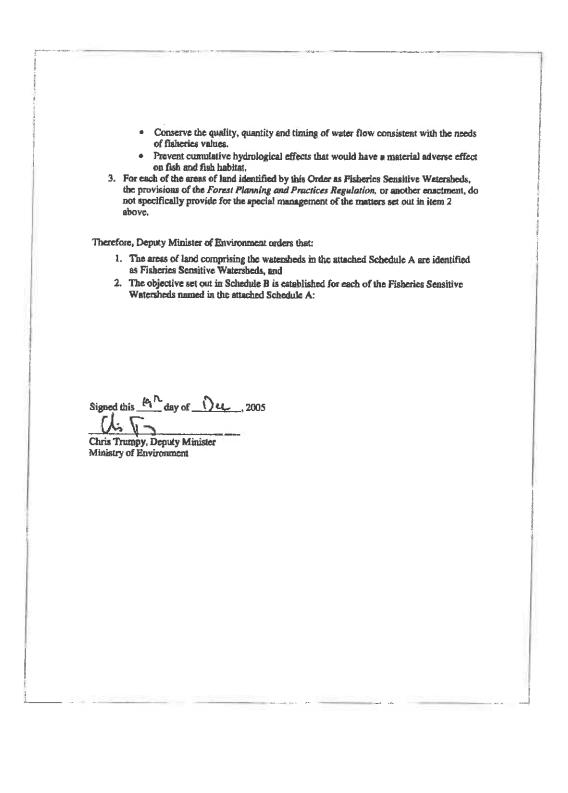
# **Fisheries Sensitive Watershed**

Vancouver Island currently has 11 Fisheries Sensitive Watersheds (FSW), two of which are in the Campbell River Natural Resource District (Artlish River FSW and Memekay River FSW). The remaining 9 designated FSWs are in the South Coast Natural Resource District.

When FRPA was introduced the Artlish and Memekay were chosen for FSW designation because those 2 watersheds had both an inventory of significant fish population(s) to confirm "downstream fisheries values" and a Watershed Assessment Plan (WAP) to confirm "watershed sensitivity".

The GAR Order for Vancouver Island:





Gazetted (FSW) Name <sup>1</sup>	Forest District	GIS FSW Identifier <sup>2</sup>	Watershed Code
Artlish River	Campbell River	F-1-001	9306711
Effingham River	South Island	F-1-002	9301954
Escalante River	South Island	F-1-003	9304808
Gordon River	South Island	F-1-004	9300547
Hatton Creek	South Island	F-1-005	93007170025700388
Hemmingsen Creek	South Island	F-1-006	93005380022100344
Klanawa River	South Island	F-1-007	9300755
Macklush Creek	South Island	F-1-008	930147
Memekay River	Campbell River	F-1-009	920725300358
Nahmint Alver	South Island	F-1-010	9301508
Toquart River	South Island	F-1-011	9302305

Schedule A - Gazetted	Names of Fisheries Sensitive	Watersheds (FSW)

The gazetted name of a creek or river at the lowest (downstream) point in the named fisheries sensitive watershed.

<sup>2</sup> For the purposes of this Order, the current GIS fisheries sensitive watershed polygon information is based on 1:50,000 scale BC Watershed Atlas (Watershed Code) boundaries. These will be replaced with 1:20,000 scale BC Corporate Watershed Base (CWB) polygon boundaries

and associated watershed codes as they become available in 2006. <sup>3</sup> The watershed area above the confluence of the Nahmint River with Nahmint Lake.

# Schedule B - Objective for Fisheries Sensitive Watersheds named in Schedule A

For each of the Fisherics Sensitive Watersheds identified by this Order, the objective is to provide, within the normal forest rotation, special management of the amount, timing and distribution of primary forest activities, in order to:

- i) conserve the natural hydrological conditions, natural stream bed dynamics and integrity of stream channels in the Fisheries Sensitive Watershed,
- conserve the quality, quantity and timing of water flows required by fish in the Fisheries Sensitive Watershed, and
- iii) prevent the cumulative hydrological effects of primary forest activities in the Fisheries Sensitive Watershed from resulting in a material adverse impact on the fish habitat of the watershed.

## Requirements for establishing a FSW:

Government has developed a procedure manual titled: *Fisheries Sensitive Watershed: Default-objectives and Designation Procedure* that details the technical aspects of the regulatory designation process that government uses to determine if a watershed meets the requisite fish values and sensitivity tests required to be a Fisheries Sensitive Watershed.

31.63 **Default Objectives Designation Procedur** 

This work is conducted by local government under authority of the District Manager; however, the final decision on whether or not a FSW GAR order is appropriate lies with the Regional Executive Director (RED). Any member of the public, stakeholder, Licencee etc., can request that the District Manager authorize the completion of the assessments necessary to support a FSW decision.

## Comparison with a Community Watershed Plan

A Community Watershed Plan (CWP) is very similar in content to a FSW, except the FSW designation includes details about how to maintain stream morphology to protect stream channels to benefit the fish populations while a CWP focus is on intake points and management around those.

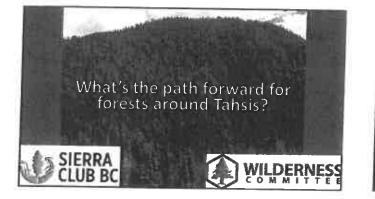
# History of the Establishment of Visual Quality Objectives in Campbell River Natural Resource District

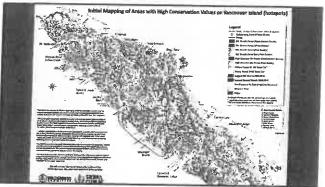
- Planning activities, reports, beginning 1993.
- October 2, 2001 District Manager set out Scenic Areas and Recommended Visual Quality Classes (RVQC) in the District.
- 2004 District Manager and Staff reviewed the Visual Landscape Inventories with TFL holders.
- May 12, 2005 The Timber Supply Area (TSA) Visual Landscape Inventory was sent to licensees for pre-advertising review.
- June 1, 2005, proposed Visual Quality Objectives compiled on one map and advertised for public review and comment.
- Letters also sent to district licensees, First Nations, local communities, members of the public expressing interest in the process.
  - Two open houses held in July
  - o Emails and letters exchanged
  - o Several field trips
  - o An all licensee meeting on August 17
  - o Several large group meetings at Stuart Sonora Island and Quadra Island
- Timeline was extended to December 2005 to allow for review.
- December 14, 2005 the proposed VQOs were established (EVQO).

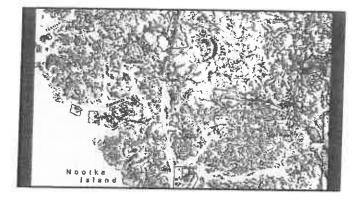
## Process for changing a VQO:

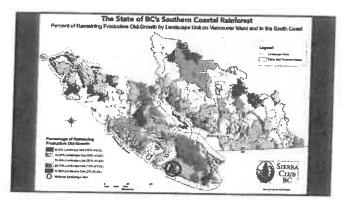
- Process is initiated by the District Manager, and the order is signed by the District Manager.
- Must be done through the Government Actions Regulation (GAR) Section 7(2)
- Typically the process includes:
  - a new inventory of the subject area
  - o consultation with interested parties, public, stakeholders, first nations, etc.


Affectiment 11 B 4





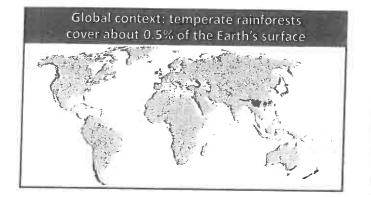













Province	Total Harvest (m <sup>3</sup> )	Total Jobs	m <sup>3</sup> Hervested to Create 1 Full-time Jo
BC	68,832,000	52,448	1,312
Ontario	12,600,000	43,099	292








Five years have parasif since the Community Forestry General Partnership entered into an agreement with the Province establishing the Cortes... read more »

#### Post Harvest Tour October 13 The Cortes Forestry General Partnership will host a public meeting on Thursday October 18

host a public meeting on Thursday October 16 at 7pm at the Klabouse Hall, This... read more =







assist in ruising awareness/attention to MicKels


and elsewhere around Jahas


 assist in patting pressure on the Pland/or the province (only it necessary)

How can we help?









#### What is Climate Justice?

#### What Is Climate Justice?

The heart of climate justice is the understanding that the urgent action needed to prevent climate change must be based on community-led solutions and the well-being of local communities, Indigenous Peoples and the global poor, as well as biodiversity and intact cosystems.

Climate justice is the understanding that we will not be able to stop climate change if we don't change the neo-liberal, corporate-based economy which stops us from achieving sustainable societies. It is the understanding that corporate globalization must be stopped.

-Global Justice Ecology Project

Principles of Climate Justice Mary Robinson Foundation

-Respect and Protect Human Rights

-Support the Right to Development


-Share Benefits and Burdens Equitably

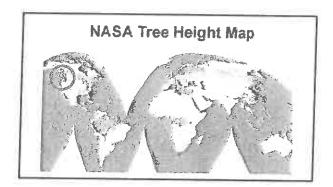
-Ensure that Decisions on Climate Change are Participatory, Transparent and Accountable

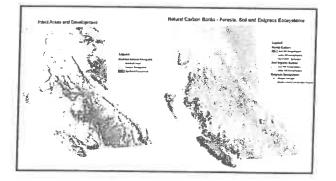
-Highlight Gender Equality and Equity

-Harness the Transformative Power of Education for climate stewardship

-Use Effective Partnerships to Secure Climate Justice


















and the second s	Unsentected	Property of	OGMA	Potel	- Total
O-G Forest Low-Mid Elevation (Good-Medium Quality)	140,000	62,000	15,000	218,000	6.5
- Forest Low-Mid Elevation (Mixed Guality)	196,000	65,000	28,000	293,008	3.69
Forest Low-Mid Elevation (Poor Quality)	198,000	36,000	11,000	265,000	7.85
Forest Low Mid Elevation (Very Low Quality)	126,000	49,000	13,000	288,000	51
O-G Forest Kigh Elevation (Good-Medium Quality)	19,000	3,000	3,000	41,000	3.28
O-G Forest High Elevation (Poor Low Quality)	46,000	47,000	4.050	116,000	3.4%
Mataire Forest 60-140 Years Old	456,000	35,000	9,000	503,000	14.00
come Forest 31-59 Years Old	2,005,000	16.000	10.000	1,021,000	30.5%
logged Old-Growth 2006-2016	\$7,000		1,000	88,000	2.64
apped Second Growch 2006-2016	191,000	1		192,000 1	3.7%
Forest or No Dela	270,800	98,000	12,000	280,000 2	2.3%
Urban of Rutal	126,000	1,000		127,000	3.6%
Nation	80,000	16,000	1.000	96.000	2.8%
Const that Watermanner allowed paral bilance malgi-instant	141.00	a the second second	107.001	LINAR	











# NDP platform on old-growth (page 61)

"In partnership with First Nations and communities, we will modernize land-use planning to effectively and sustainably manage BC's ecosystems, rivers, lakes, watersheds, forests and old growth, while accounting for cumulative effects. We will take an evidence-based scientific approach and use the ecosystem-based management of the Great Bear Rainforest as a model."





# SIERRA CLUB BC